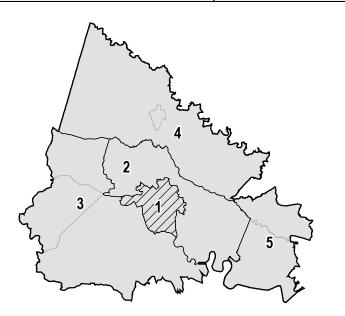


Functional Classification Actions
1985 Functional Classification System
March 4, 1976
1995 Functional Classification
May 10, 1993
2005 Functional Classification
pending



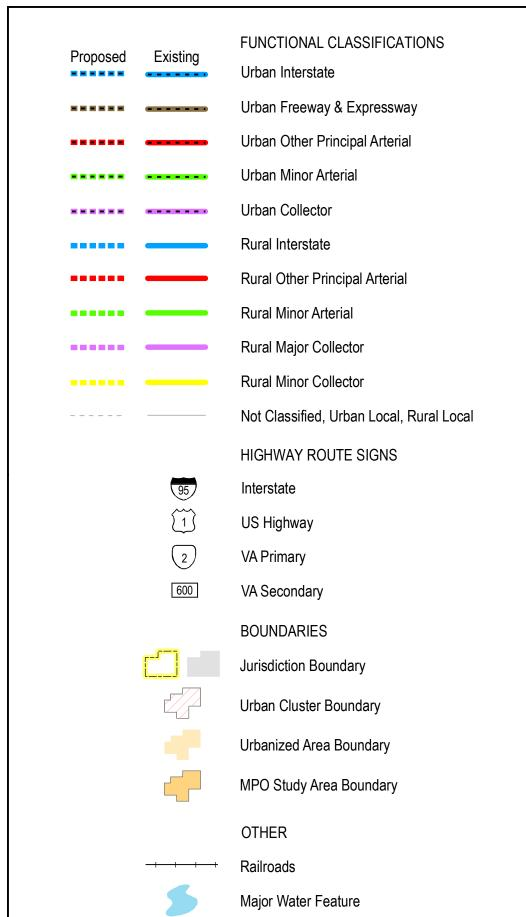
The accuracy or completeness of this map is not guaranteed or warranted.

The purpose of this map is to illustrate the Commonwealth of Virginia's official highway funcational classification system. Information and mileages stated on this map are relevant to the highway functional classification system only.

Jurisdiction Boundaries, Urban Cluster Boundaries, Urbanized Area Boundaries, and MPO Study Area Boundaries based on Census 2000 data. However, some boundary data has been modified, or smoothed, for transportation planning purposes. Urban Cluster Boundaries are only shown when outside of Urbanized Area Boundaries.

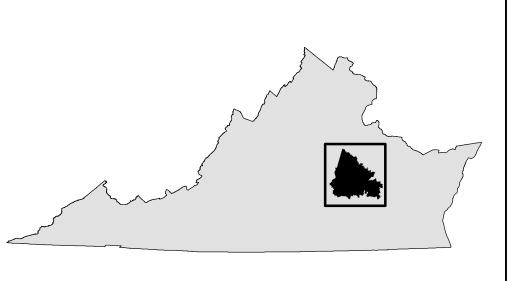
Request for information on the functional classification of roads on this map should be addressed to: Virginia Department of Transportation, Transportation and Mobility Planning Division, State Transportation Planner, 1401 East Broad Street, Richmond VA 23219. 804-786-2985 (TTY users, call 711).

Copyright © 2006 by Commonwealth of Virginia, Department of Transportation, Transportation and Mobility Planning Division, All Rights Reserved.



VIRGINIA HIGHWAY FUNCTIONAL CLASSIFICATION

City of Richmond portion of
The Richmond Area MPO
2005 Functional Classification
(Map #1 of 5)







Richmond Area MPO

RICH